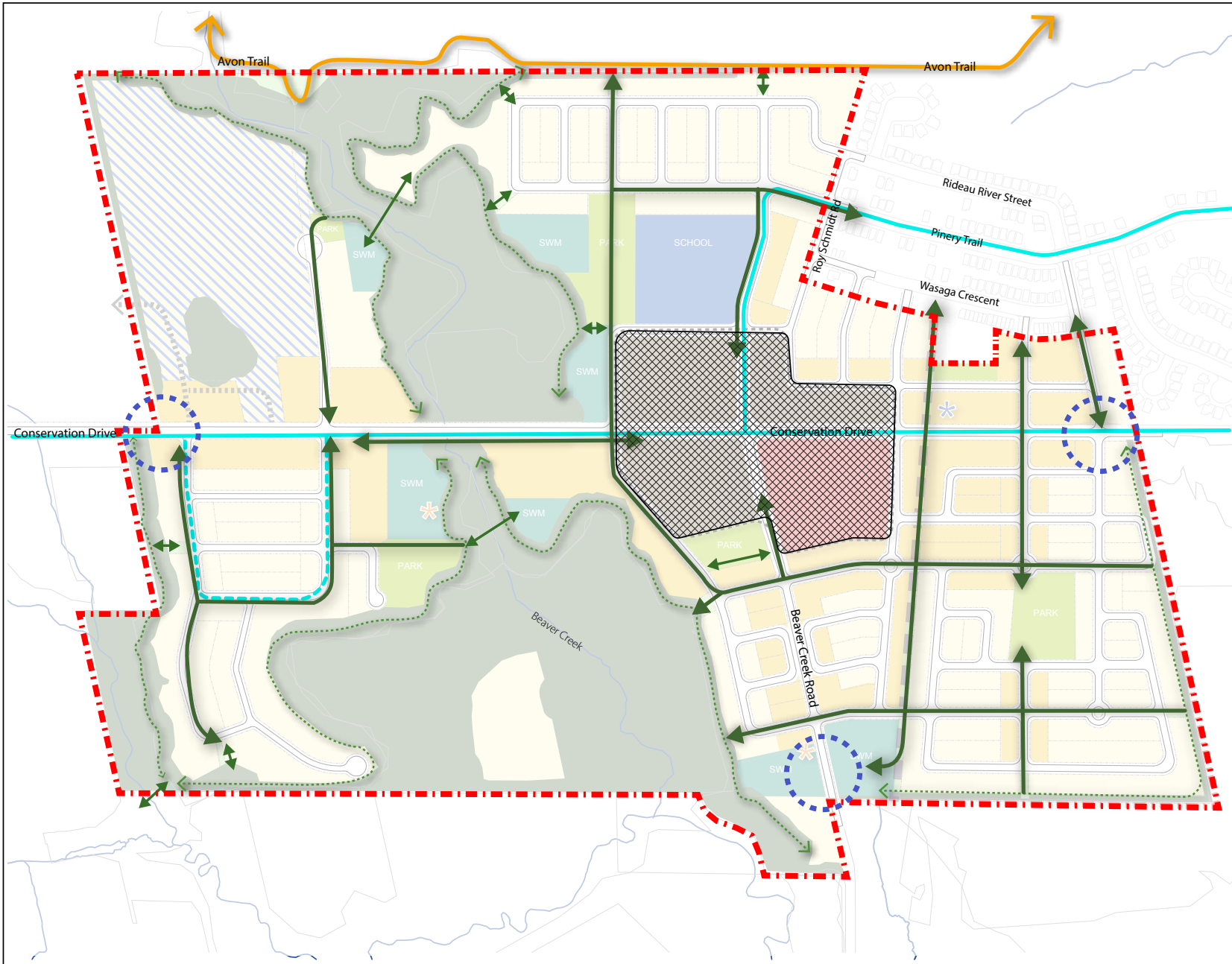













MAP 5 ACTIVE TRANSPORTATION



LEGEND

-  District Plan Boundary
-  Mixed Use Centre
-  Gateways
-  Recommended Transit Route (Potential Roads)
-  Recommended Transit Route (Potential Interim Use of Roads)
-  Potential Trail System
-  Potential Trail Connections
-  Trails within Buffer Area
-  Existing Trails
-  Natural System (includes buffer)
-  Watercourse

